### Applications in Municipality of Lamia



### Workshop Turkey 18-19.10.2012





Co-funded by the European Union

### Timeline

		05 June 2012	18 October 2012	01 March 2013
		Ws built by the city (closed for developers)	Ws built by the city (open for developers)	Fine tuning of Ws built by the city
	Web apps	Web app for the citizens	New Web site for the citizens	
		Mobile app for Win Phone on Lab mode	Mobile app for Win Phone on MarketPlace	Mobile app for Win 8 on MarketPlace
			Mobile app for Android on Lab mode	Mobile app for Android on Google Play
				Mobile app for iOS on Lab mode
E		Ws built by the city (closed for developers)	Ws built by the city (open for developers)	Fine tuning of Ws built by the city
	Web apps	Web app for the citizens	New Web site for the citizens	
		Mobile app for Win Phone only for employees	Mobile app for Win Phone on MarketPlace	Mobile app for Win 8 on MarketPlace
			Mobile app for Android on Lab mode	Mobile app for Android on Google Play
				Mobile app for iOS on Lab mode
lity	Open Data	Ws built for the city (closed)	Ws built for the city (open)	Fine tuning of Ws built by the city
		Web app for the citizens from third party		
		None mobile app	Mobile app for Win Phone on Lab mode	Mobile app for Win 8 on MarketPlace
	apps			Mobile app for Android on Lab mode
Dissemination		Alignment of dissemination strategy with promotion policy of CitySDK	Event show for academic audience Event show for mechanics community	Roadshow for everyone Workshop for Developers Thematic meetings with key-factors in the city

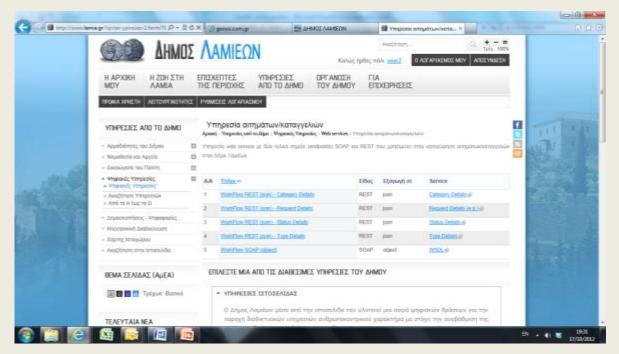




# Participation web applications

Open data from public applications built for participation by the city :

•http://www.lamia.gr/?q=tax-ypiresies-2/term/719

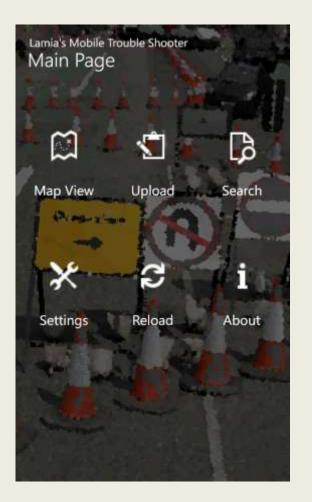


### Next plans :

•Fine tuning of existing Web services with CitySDK specifications







Lamia's Mobile Trouble Shooter Settings

Select the threshold according to which your position marker is updated.

#### 10 meters

This application uses your current location to improve your mapping experience. You may disable Location Services. Position data are retained only as long you run the respective services.

 $(\mathbf{x})$ 

Activate Location



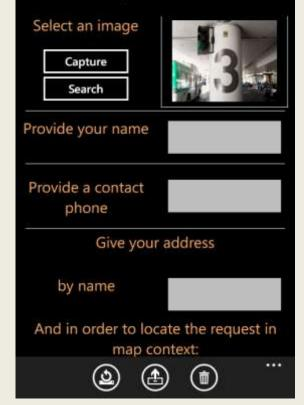
...

Lamia's Mobile Trouble Shooter Submit Request Choose a name request indicator Select a category Αιτήματα Select a type 3A Provide a description Select an image ... (ల్రి)  $(\mathbf{A})$ delete reset saved



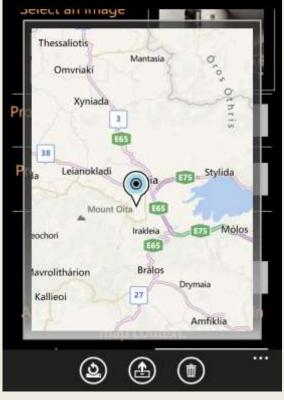


#### Lamia's Mobile Trouble Shooter Submit Request





#### Lamia's Mobile Trouble Shooter Submit Request



#### Lamia's Mobile Trouble Shooter Request Details

#### request There is a broken street light that needs to be replaced

Category	AIT
Туре	Av
Status	MI

Αιτήματα Αντικατάσταση Λαμπτήρων ΜΗ ΑΝΗΛΕΙΜΜΕΝΟ





#### Lamia's Mobile Trouble Shooter Delete Request Form









Our goal till next Workshop:

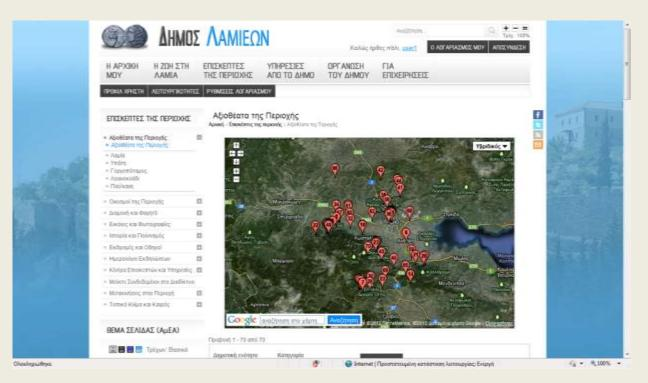
- •Apply of last CitySDK specifications
- •Development for platforms Android and iOS
- •Upgrade of all Windows Phone apps to Windows 8
- •Alert for prevention of forest fires and natural disasters





### **Tourism web applications**

•<u>Open data from public applications built for tourism :</u> http://www.lamia.gr/?q=tax-ypiresies-2/term/720



#### Next plans :

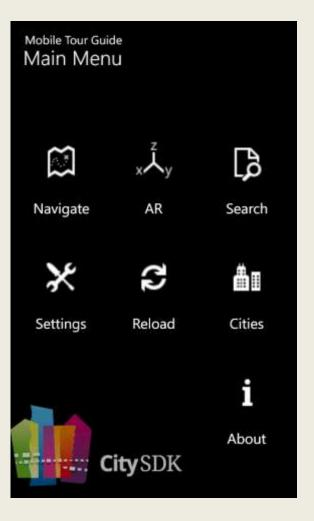
•Fine tuning of existing Web services with CitySDK specifications





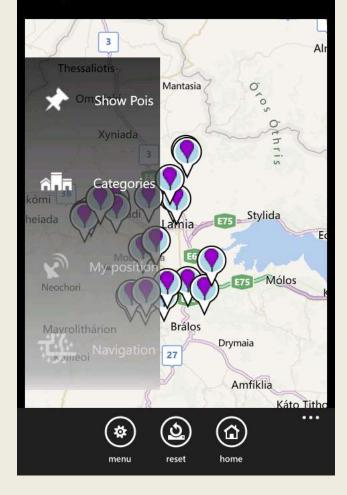
### Tourism mobile apps







### Mobile Tour Guide





# Tourism mobile apps

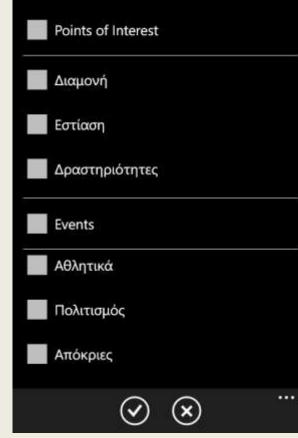
Mobile Tour Guide Search Pois/Events					
Q					
POIs Search					
Select Category					
Αξιοθέατα					
Πλατανόδασος Σπερχειού					
Κεφαλόβρυσο Μεξιατών					
Άλσος Αργυροχωρίου					
Καταρράκτης και Νερόμυλος Υπάτης					

ΞΣΙΣ

J.T. 85 PF 15

### Tourism mobile apps

#### Mobile Tour Guide Select Categories



#### Mobile Tour Guide Select Preferences

Select the threshold according to which your position marker is updated.

#### 10 meters

Select the range in which Pois are identified as nearest.

#### 10 meters

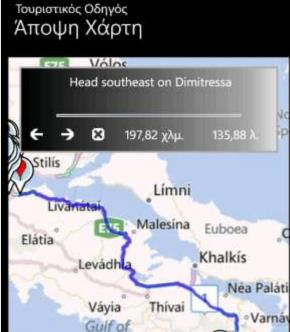
Background sounds of this application may pause, resume or stop the actively playing music.

Activate Sounds

....

This application uses your current

 $(\mathbf{x})$ 



Piraeus

Aivina

Salamis

Saronic Gulf

(**a**)

Alkionidhon

Corinth

Argos

\*

655



Athen

Glifádha

Anávissos



# Tourism mobile apps

Our goal till next Workshop:

- •Apply of last CitySDK specifications
- •Development for platforms Android and iOS
- •Upgrade of all Windows Phone apps to Windows 8

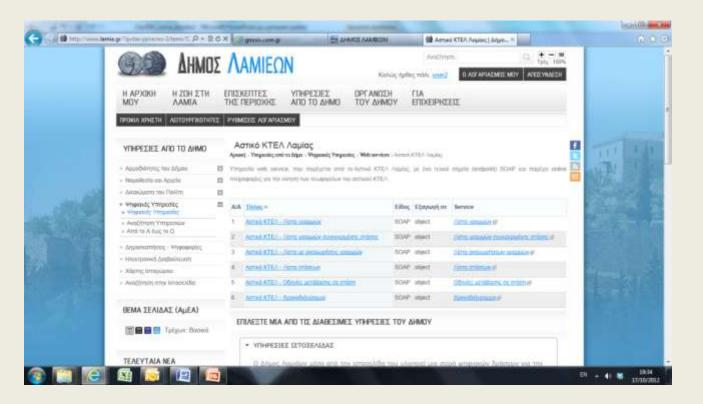




# Mobility web applications

Open data from public applications built for mobility in the city :

• <u>http://www.lamia.gr/?q=tax-ypiresies-2/term/724</u>



#### Next plans

•Gathering of all mobility datasets





### Mobility mobile apps



City SDK

Co-funded by the European Union

#### Lamia Urban Transportation Main Menu





**Bus Lines** 

**Bus Arrivals** 

**Bus Stops** 



Line Info

Search

About



**Trip Planner** 


Settings



#### Lamia Urban Transportation **Bus Arrival Time**

Bus Stop Name:	TEI
Bus Line:	TEI - AFETHRIA
Arrival Time:	2'
Next Bus Arrival Time:	14'









### Mobility mobile apps

#### Lamia Urban Transportation Near Bus Stops

**Bus Stops** IKA. EKTHESI PARKO

**Bus Lines IKA-KTEL, TEI-PARKO** IKA-KTEL **RODITSA-PARKO, TEI-**IKA

#### Show on Map

#### Lamia Urban Transportation Near Bus Stops



Lamia Urban Transportation **Trip Planner** 

Bus Stop Departure TEI **Bus Stop Arrival** 1/3

2/3

3/3

Line

Arrival

Line

Departure

Departure

Departure:

Arrival

Arrival

Line

KTEL

#### Duration: 9'

RODITSA 15/10/2012 8:43 pm DELTA 15/10/2012 8:52 pm TERMA

#### Duration: 0'

On foot 15/10/2012 8:52 pm TERMA 15/10/2012 8:52 pm AFETHRIA

#### Duration: 10'

**KTEL - IKA** 15/10/2012 8:55 pm AFETHRIA 15/10/2012 9:05 pm





# Mobility mobile apps

Our goal till next Workshop:

- •Apply of last CitySDK specifications
- •Development for all well known platforms Windows 8, Android and iOS



